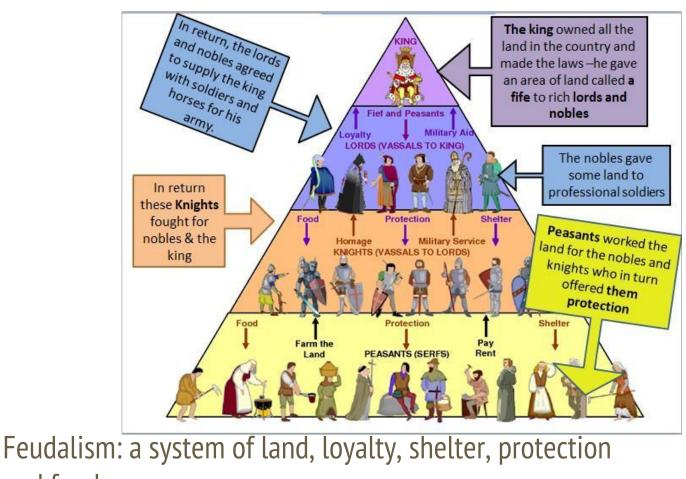
Medieval Manors

Humanities 8 Ms. Shin

What is a manor?


The manor was the lord's estate. A manor system was a basic economic arrangement. It rested on a set of rights and obligations between a lord and his serfs. The lord provided the serfs with housing, farmland, and protection from bandits. In return, serfs tended the lord's lands, cared for his animals, and performed other tasks to maintain the estate.



and food

What does a manor look like?


A manor typically covered only a few square miles of land and usually consisted of the lord's manor house, a church, and some woodlands. Fifteen to thirty families lived in the village on the manor. Fields, pastures, and woodlands surrounded the village. It was a self-sufficient community because they were able to raise or produce nearly everything that they and their lord needed for daily life.



Example of a manor on a hill



The Marksburg, Germany




Tourbillon and Valere, Switzerland



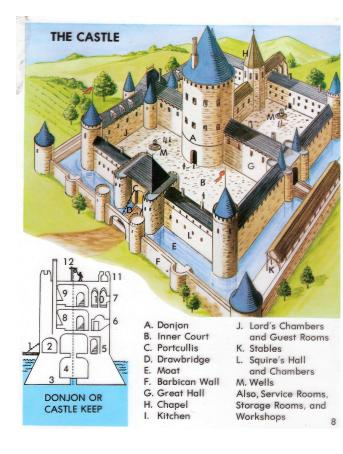
Civita di Bagnoregio, Italy (Tuscan region)




Castle Eltz, Germany



St. Michael Rock, France





Example of a moated manor/castle



Chateau de la Mothe-Chandeniers, France



Ter Wallen Castle, Belgium



Broughton Castle, England



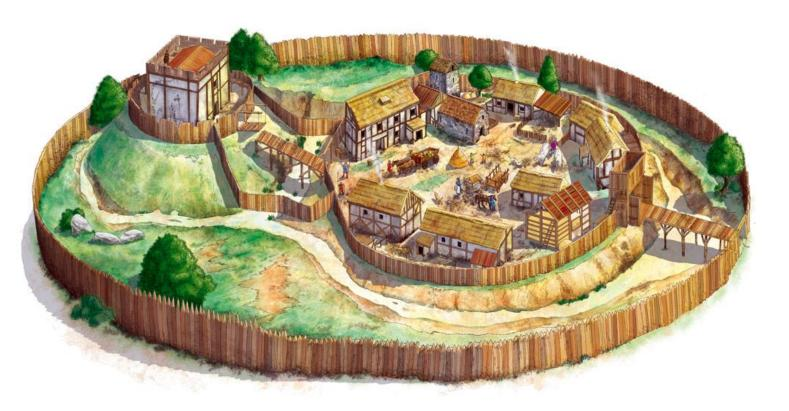
Caerlavaerock Castle, Scotland



Vischering Castle, Germany

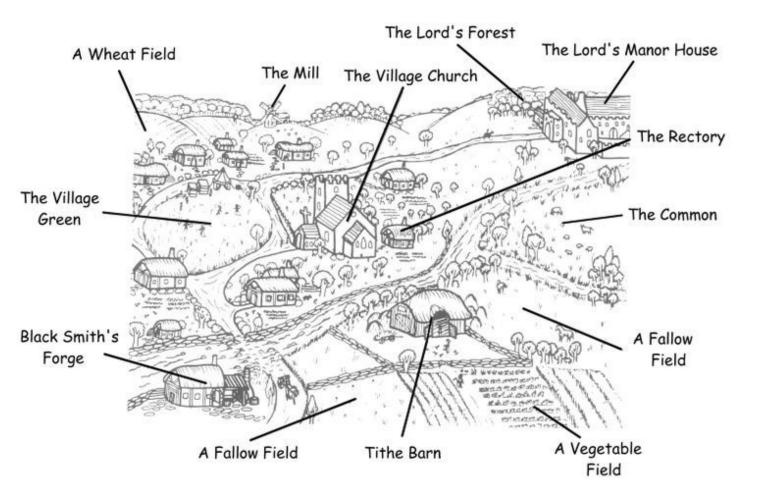


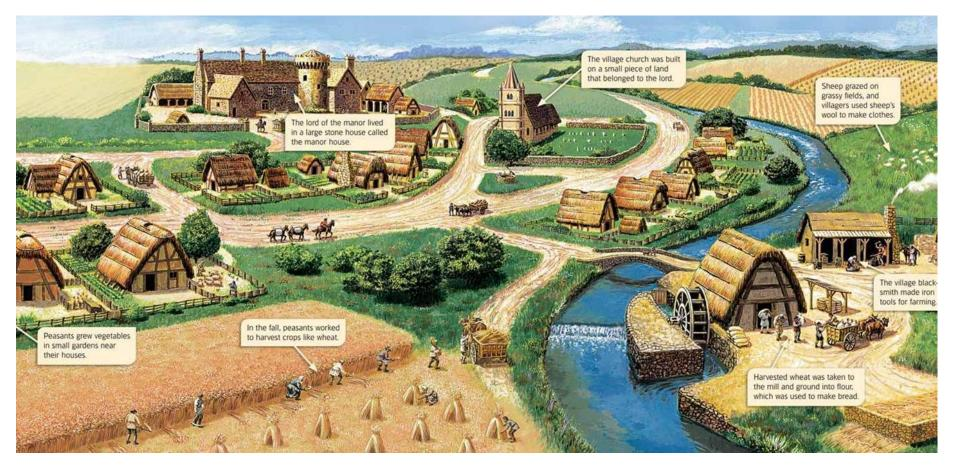
Mont Saint Michel, France (Abbey)



Medieval manor village, basic layout





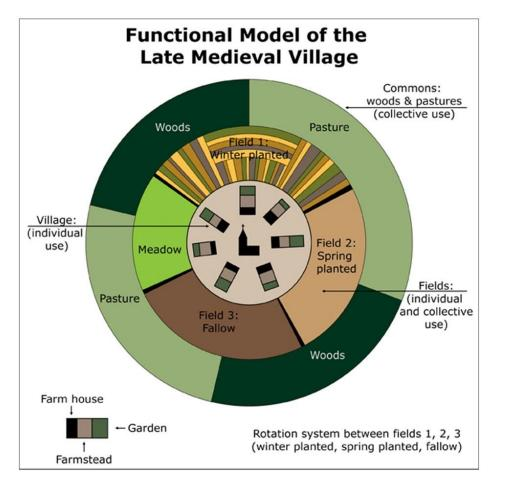


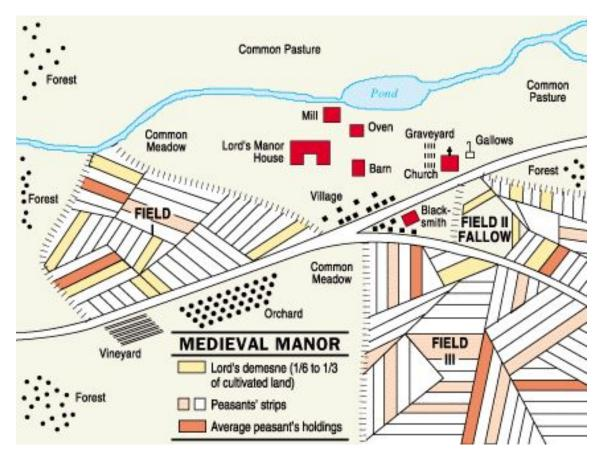
Link: The Medieval Village

http://medievalmanor.tripod.com/manor_full.htm

Manor: Virtual Tour

http://medievalmanor.tripod.com/manor_full.htm





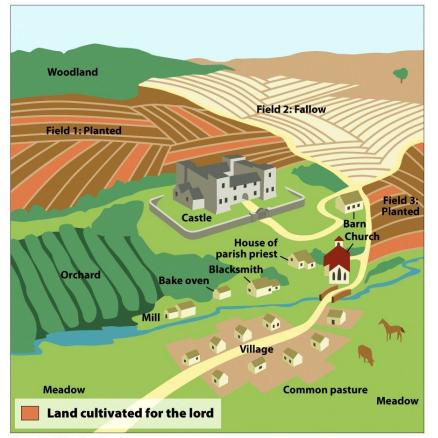
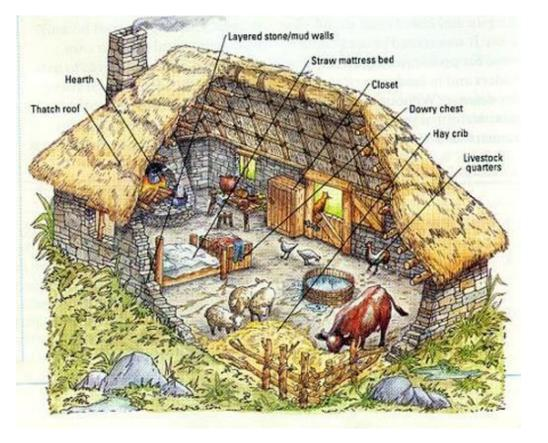


Figure 10.1 A Medieval Manor Chapter 10, *A History of Western Society*, Tenth Edition Copyright © 2011 by Bedford/St. Martin's Page 276



Peasant cottage



Peasant crofts (little gardens)



Revived peasant cottage



1909, Ireland




Cotswolds, England



Medieval garden/orchard




Medieval town church: typically, the tallest structure in a village



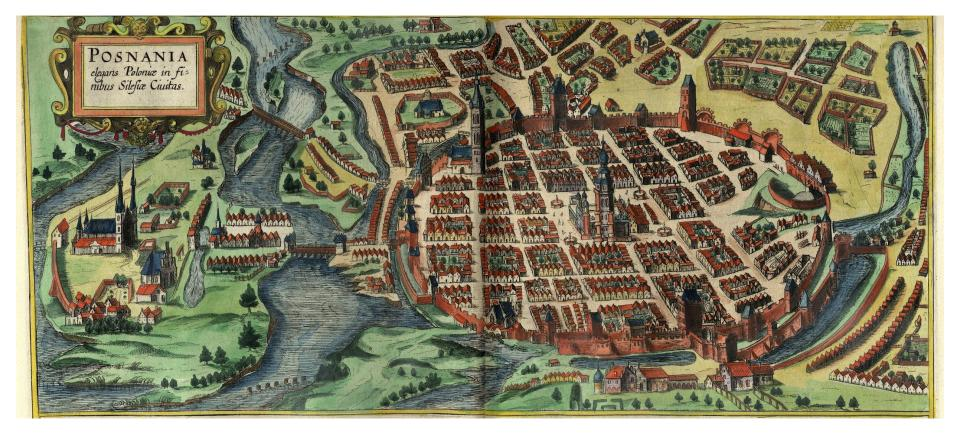
St. Andrews, England

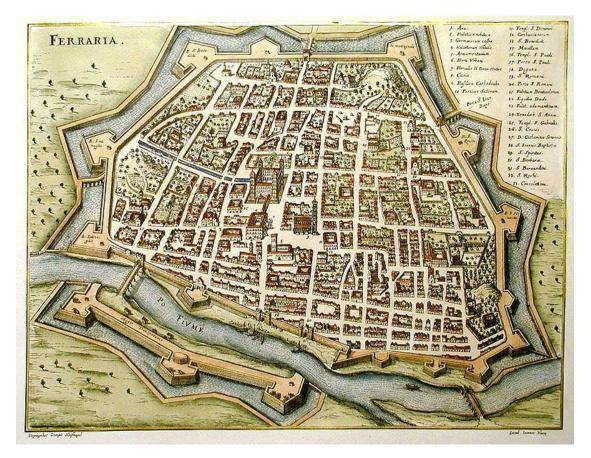


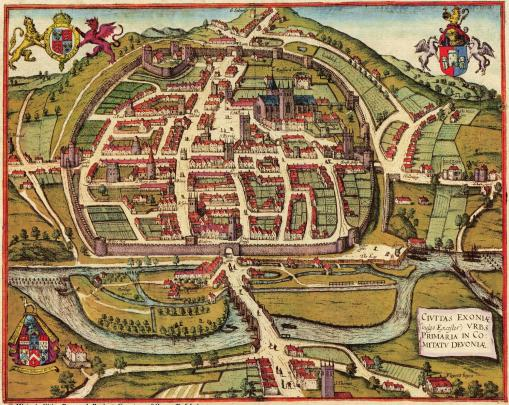
St. Emilion, France











© Historic Cities Research Project. Courtesy of Ozgur Tufekci



Montefioralle, Italy



Carcassonne, France

How to design a town map

http://www.fantasticmaps.com/2013/03/how-to-design-a-town/

- 1. Add terrain and major locations
- 2. Place main roads
- 3. Place minor roads
- 4. Fill in with structures

How to draw a map

http://www.fantasticmaps.com/2015/02/how-to-draw-a-map/